

ENVI ONEBUTTON™ UAS ÉS LÉGI FELVÉTELEK FELDOLGOZÁSA

KÁKONYI GÁBOR, GEOIQ KFT.

+36 30 931 0626.



ENVI OneButton Products





ENVI and ENVI OneButton products provide customers with an end to end solution to analyze UAV and aerial imagery

ENVI OneButton™ Products Overview



ENVI OneButton ™

- Easily orthorectify and georeference aerial and UAV data
- Requires no training in photogrammetry
- Integrated with ENVI

ENVI OneButton Professional

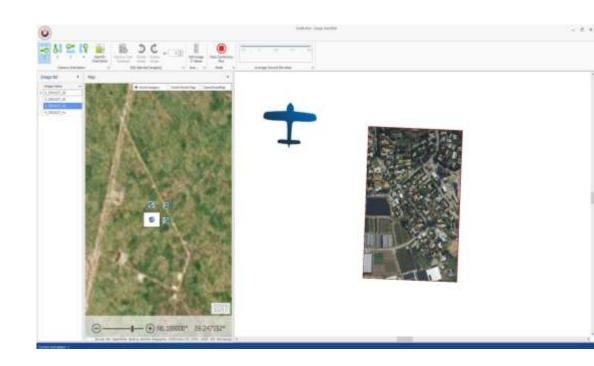
- Includes all OneButton™ Automation
- Fine tune image matching
- Complete control over the photogrammetric process
- Advanced editing & QA modes
- Integrated with ENVI



ENVI OneButton™ Features



- Supports ground control points (GCPs)
- Indifferent to camera, lens, and camera angles
- Supports all format sensors for efficient coverage of large areas
- Supports multispectral and multiband imagery
- Precise positioning of nadir and oblique imagery
- Uses GPU and multiple cores for very fast processing
- Processing report




ENVI OneButton™ Output Products



- GeoTIFF OrthoMosaic
- Rapid GeoTIFF OrthoMosaic
- Approximate DTM
- 3D Sparse Point Cloud
- 3D Dense Point Cloud
- Esri Mosaic Dataset
 - Publish to ArcGIS Server
 - Publish to ENVI Services Engine






ENVI OneButton™ Processing Report



- Project Statistics
- Processing Results
- Snapshots of Mosaic & DEM
- Quality metrics of point correlation
- Drag and drop the results into ENVI
- Enhance results with OneButton Professional



ENVI OneButton Professional™




- All of the automatic processing included with ENVI OneButton™
- Complete control over the photogrammetric process
- Support for large orthomosaics
- Geoclipboard
- Real time progress, auto-save and recovery capability



Generate Aerial Imagery Products




Orthomosaics



Generate Aerial Imagery Products



Digital Elevation Models



Generate Aerial Imagery Products



True Color 3D Point Clouds



ENVI and ENVI OneButton™ Summary



- Supports aerial and UAV collection platforms
- Ability to process tens of thousands of images
- New, high quality imagery to extend advanced analytics of ENVI



